

First Amendment to Preliminary Land Development Plan

Pittsburgh Arena Real Estate Redevelopment LP July 25, 2022 Revised: September 19, 2022

-1

Amendment to Section 1: Introduction & Section 2: Regulating Plans

Section 1: Introduction

1.1 Purpose

The Preliminary Land Development Plan (PLDP) for the redevelopment of the Lower Hill was approved, with conditions, by the Planning Commission of the City of Pittsburgh on December 2, 2014. Since that time a number of elements of the plan have been implemented and are now complete. The Applicant and Property Owners, the Sports and Exhibition Authority and Urban Redevelopment Authority, desire to amend the PLDP at this time to reflect completed work, prior approvals and market conditions. This First Amendment to the PLDP replaces text and figures where indicated and unless otherwise noted the text and organization of the PLDP as approved remains unchanged.

The PLDP as initially submittal is dated September 19, 2014. the PLDP was approved, after revisions, on December 2, 2014. References to figures are based on the PLDP document conforming to the December 2014 approval.

- 1.2 Organization of the Document No change
- 1.3 Overview and Planning History No change
- 1.4 Sustainable Community
 In June 2017 the project achieved LEED-ND Gold Level
 Certification under LEED-ND Version 2009, Stage 2 Submittal.
- 1.5 Legacy and Placemaking No change

Section 2: Regulating Plans

2.1 Introduction No change

- 2.2 The Special Planned District SP-11 Lower Hill was adopted by Pittsburgh City Council Effective Date February 10, 2015.
- 2.3 Sustainability Requirements and Strategies In June 2017 the project achieved LEED-ND Gold Level Certification under LEED-ND Version 2009, Stage 2 Submittal.
- 2.3.4.C. Public ROW Sustainable Streets
 In 2019 Logan Street (Street 1), Fullerton Street (Street 2)
 and a portion of Wylie Avenue (Street 5) between Logan
 Street and Crawford Avenue were constructed and dedicated to the City of Pittsburgh as public right-of-way. The
 details and elements reflecting the Sustainable Streets
 Guidelines are the basis of future right-of-way standards.

In February 2022 the Art Commission of the City of Pittsburgh approved the standard details, materials, and furnishings within the Lower Hill District.

2.4 Blocks

Figure 2.24 is revised (as shown in the next page) to reflect the following:

September 3, 2015, the planned Blocks were created by recorded subdivision (Plan No. 1)

January 10, 2019 Logan Street (Street 1), Fullerton Street (Street 2) and a portion of Wylie Avenue (Street 5) between Logan Street and Crawford Avenue were constructed and dedicated to the City of Pittsburgh as public right-of-way including completed sidewalk improvements.

December 21, 2017, Block H was revised by recorded subdivision (Plan No. 2) and includes Parcels H and H-r. Parcel H is identified as Urban Open Space.

June 22, 2021, Block G was further subdivided into Parcels G1, G2, G3 and G4 (Plan No. 3). Parcel G4 includes an area identified for stormwater management systems and upon completion shall be identified as Urban Open Space.

Streets 3, 4 and the portion of Wylie Street (Street 5) between Logan Street and Washington Place are no longer planned for improvement. These planned streets are vacated by Ordinance_____with the transfer of land to the adjacent Blocks as indicated in the revised Figure 2.24.

Urban Open Space was approved by FLDP for Block H, and Block G and the remaining planned Urban Open Space for Blocks A, B, and F is revised as indicated in Figure 2.24.

2.4 Blocks

Updates to Figure 2.24 Block Regulating Plan



Bloo	ck	Developable Acreage	Urban Open Space Acreage			
	Sub-D	District 1,2				
Δ.	A1	2.87				
Α	A2		0.48			
В	B1	3.24				
	B2		0.55			
С	С	5.29				
	Webster Easement		0.16			
D		2.23				
E		2.56				
F	F1	1.28				
	F2		1.30			
	G1	1.40				
6	G2	0.77				
G	G3	0.27				
	G4		0.67			
Н			0.66			
HR		0.23				
1			0.45			
Frankie Mae Pace Park			0.96			
Total		20.14	5.24			

^{*} Parcel "J" is outside the SP-11 Lower Hill district and was improved as part of the Frankie Mae Pace park improvements and is identified for information purposes only.



2.5 Streets and Pedestrian Connections

Figures 2.25 and 2.26 are revised to reflect the Block revisions identified in Section 2.4 and as follows:

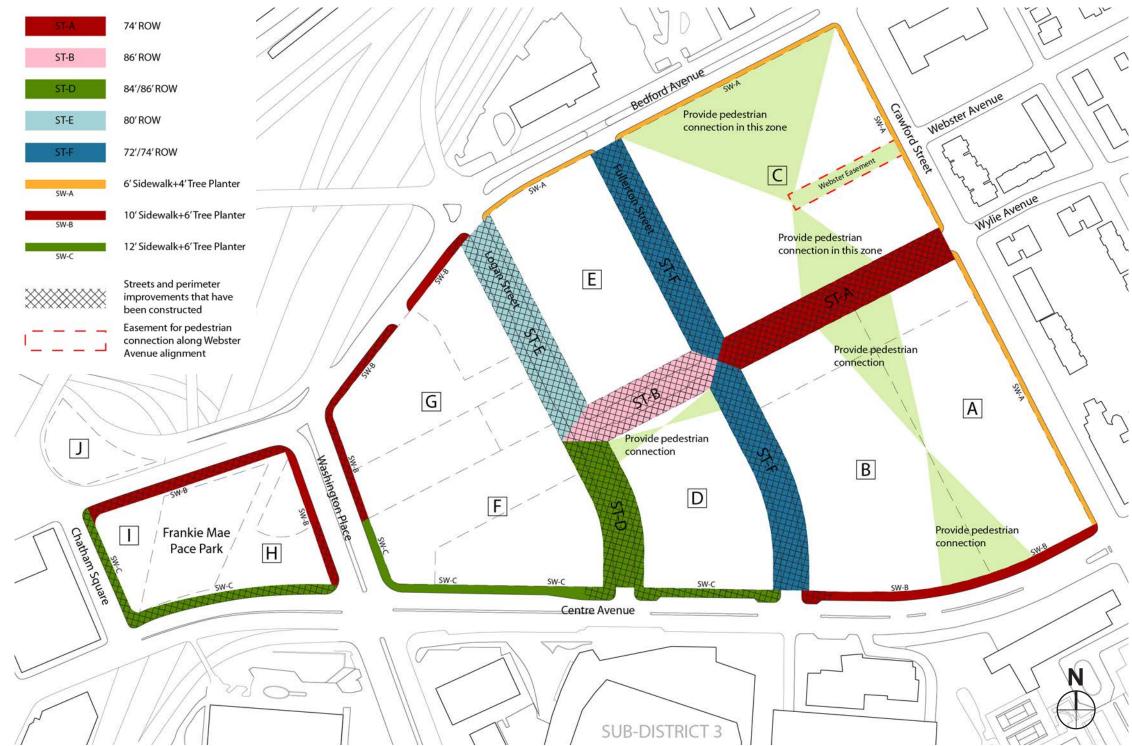
Blocks A, B and C are modified, the required easement aligning with Webster Street is retained.

Pedestrian connection zones are retained and modified in Blocks A, B and C.

Pedestrian connection zones are added in Block D.

Updates to Figure 2.25 Accessible Streets Diagram (Shown below)

and Figure 2.26 Street and Connections Regulating Plan (Shown right)



E B A

Figure 2.25 Accessible Streets Diagram

Streets with 5% slope or less

Streets with more than 5% slope

Figure 2.26 Street and Connections Regulating Plan

2.6 Open Space and Courtyards

A. Urban Open Space and Courtyards General:

Figure 2.27 (incorporating Figure 2.29) is revised to reflect the Block revisions identified in Section 2.4, and as follows: (1) Block A includes planned development Block A1 and planned Urban Open Space Block A2. (2) Block B includes planned development Block B1 and planned Urban Open Space Block B2. (3) Block F includes planned development Block F1 and planned Urban Open Space Block F2 to be developed in two Phases. (4) Block G reflects the approved FLDP and recorded subdivision Plan No 3. (5) Block H reflects the approved FLDP and recorded subdivision Plan No 2.

B. Sub-District 3 Urban Open Spaces: no change

C. Urban Open Space Programming:

The Urban Open Space plan is revised to orient the spaces into a series of accessible areas along the historic Wylie Avenue and as an extension of the completed Frankie Mae Pace Park. A variety of sizes and configurations are planned to accommodate small, medium and large gatherings which shall promote small businesses and cultural activities.

Block A2 and B2 Urban Open Space (Community Open Space): no change to programming guidelines.

A pedestrian connector for public use at Block D is proposed, and is comprised of a widened sidewalk.

Block F2 Urban Open Space (Civic Open Space/Major Public Destination Facility Plaza) located at the heart of the SP-11 Lower Hill District is intended to accommodate community gatherings and festivals. The space shall complement the adjacent Major Public Destination Facility, PPG Paints Arena, across Centre Avenue in conjunction with the constructed Festival Street section of Logan Street between Wylie Avenue and Centre Avenue. The Block F2 Urban Open Space shall enhance the retail nature of the planned adjacent development and the cultural legacy of Wylie Avenue and shall include retail kiosks and large gathering spaces. The design shall include accessible pathways connecting Washington Place and Logan Street with seating areas. Once completed this planned Open Space will connect to the Block G4 Urban Open Space.

Block G4 Urban Open Space (Civic Open Space/Major Public Destination Facility Plaza) as identified in the approved FLDP is intended to include accessible pathways connecting Washington Place and Logan Street with seating areas and small and large gathering areas and is planned to connect with private plazas on Block G1. Block G4 is planned to connect to planned development on Blocks G2 and G3. Once completed this planned Open Space will connect to the planned Block F2 Urban Open Space.

Block H Urban Open Space is completed and is part of the Frankie Mae Pace Park.

2.6 Open Space and Courtyards

D. Development Schedule for Urban Open Space:

Block A2 and B2 Urban Open Space (Community Open Space): either block shall be commenced upon approval of the first FLDP for the development on any of Blocks A1, B2 or C and may be completed in accordance with a phasing plan approved by the Planning Commission. The Block A2 and B2 Urban Open Space shall be completed no later than the issuance of the final occupancy permit for the second to last parcel to be developed on the entirety of Blocks A1, B1 and C.

The planned Urban Open Space on Block F2 shall be commenced not later than May 4, 2023 which is two years following the approval of the FLDP for Block G1 and G4 which occurred on May 4, 2021. Block F2 Urban Open Space shall be improved in two phases. Phase 1, the upper section abutting Logan Street, shall provide for an accessible pathway from the G4 central lawn area to Logan Street, thereby extinguishing the temporary easement across G3. Phase 2, the lower section abutting Washington Place and Centre Avenue, shall be completed on or before the occupancy of the building on Block F1, thereby extinguishing the temporary easement through the G1 building. The completion of Phase 2 provides a permanent, accessible pathway from Washington Place at both the Bedford Avenue and Centre Avenue intersections to Logan Street and in the reverse. Refer to Figure 7.9.2 which diagrams the phasing and accessible pathways.

Block G4 Urban Open Space (Civic Open Space/Major Public Destination Facility Plaza) has commenced based on the approved FLDP.

Block H Urban Open Space is completed and is part of the Frankie Mae Pace Park.



Figure 7.9.2 F2 urban open space development phasing diagram

2.6 Open Space and Courtyards

Updates to Figure 2.27 and 2.29 Urban Open Space and Courtyards Regulating Plan (Shown right)



PROJECT	DETAILS				
Total Acreage	42.03				
Required Urban Open Space	4.20				
URBAN OPEN SE	PACE PROVIDED				
Block A	0.48				
Block B	0.55				
Webster Easement	0.16				
F2	1.30				
G4	0.67				
Н	0.66				
Total Above	3.83				
ı	0.45				
Frankie Mae Pace Park	0.96				
Sub District 3	1.52				
Total Provided	6.76				

^{*} Parcel "J" is outside the SP-11 Lower Hill district and was improved as part of the Frankie Mae Pace park improvements and is identified for information purposes only.



2.7 Street Frontages

Figure 2.30 is revised to reflect the Block revisions identified in Section 2.4 and as follows: (1) Frontage Types B,C,D,E and F are permissible abutting Block A2 and B2 Urban Open Space, (2) Frontage types A,B,C,D are permissible along the parcel line of Block A1 and B2 in anticipation of an Alley, (3) Frontage types E and F are permissible abutting Block G4 and F2 Urban Open Space.

2.7.1. Frontage Types No changes

2.7.2 Frontage Type Applications

Figures 2.43 and 2.44 are revised to increase the allowable Forecourt setback at oblique corners to 50' for commercial buildings, matching the dimension provided for residential buildings. The dimension is clarified to be applicable at all exposures; north, south, east and west.

Updates to Figure 2.30 Street Frontages Regulating Plan (Shown right)

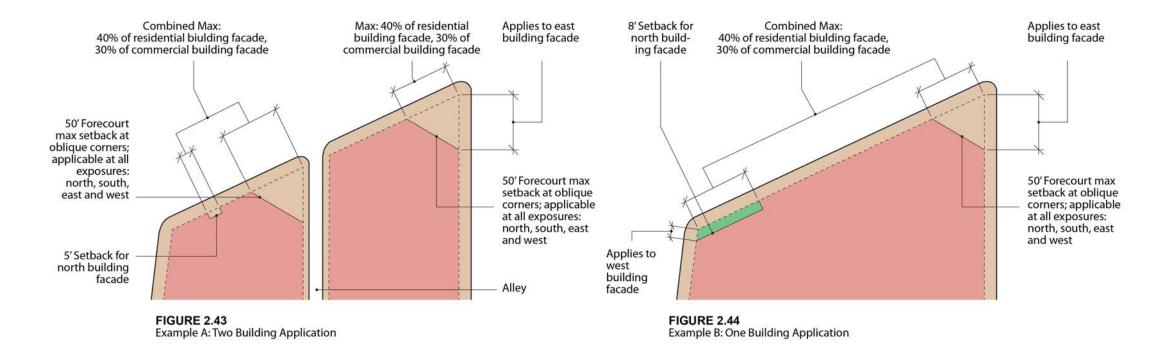


Figure 2.30 Street Frontages Regulating Plan

2.7 Street Frontages

2.7.2 Frontage Type Applications

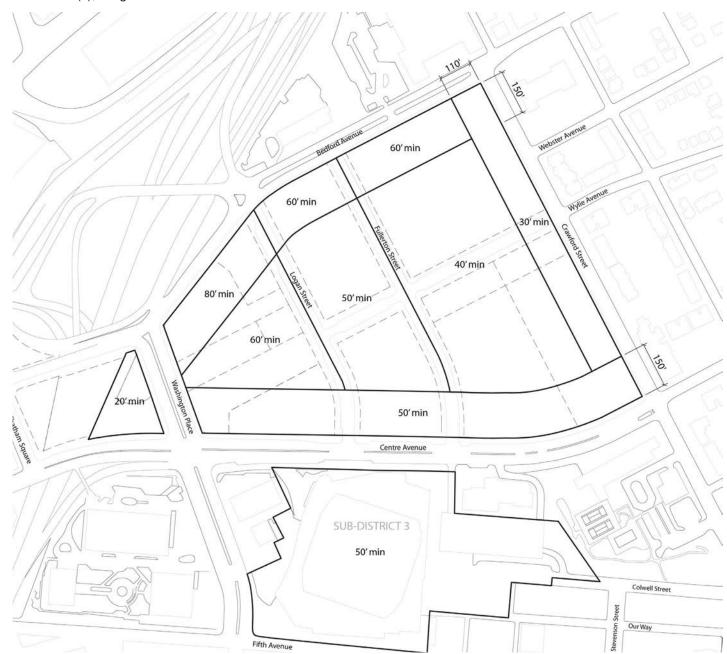
Updates to Figure 2.43 and 2.44 (Shown right)



2.8 Building Height and View Corridor

2.8.1 Building Height

Figures 2.59 and 2.60 are revised to reflect the Block revisions identified in Section 2.4. Height Zones b, d, h, i and I are revised to correct discrepancies, these shall follow the criteria established in the SP-11 Lower Hill, Section 909.01.R.5(c), Height Standards.



Minimum Maximum Height Zone Height Height Zone a 30 feet 50 feet 50-120 feet (see graphic) 50 feet Zone b 70-100 feet 40 feet (see graphic) 30-60 feet (see graphic) 150 feet Zone d Zone e 40 feet 50 feet 160 feet Zone f 130-150 feet Zone g 50 feet (see graphic) 70'max 110-130 feet Zone h 50 feet (see graphic) 50 feet 180 feet Zone i Zone j 60 feet 150 feet 140-180 feet 130'max h 110'max Zone k 60 feet (see graphic) 300-700 feet Zone I (see graphic) (see graphic) Zone m 20 feet 50 feet 50 feet 150 feet 140'max 120' max 150'max 9 130'max 150'max f 160' max n 150' max

Figure 2.59 Mimimum height requirement diagram

Figure 2.60 Maximum height requirement diagram

2.9 Parking and Service

Figure 2.66 is revised to reflect the Block revisions identified in Section 2.4 and as follows: (1) one curb cut between Block A1 and B1 is permissible along Centre Avenue, (2) one curb cut on Block A1 is permissible along Centre Avenue, (3) one curb cut on Block B1 is permissible along Centre Avenue (4) Three curb cuts on Block E are permissible along Fullerton Street, (3) two curb cuts on Block F are permissible along Centre Avenue. (4) one curb cut on Block H-R is permissible along Washington Place for building services.

Updates to Figure 2.66 Parking and Service Regulating Plan (Shown right)

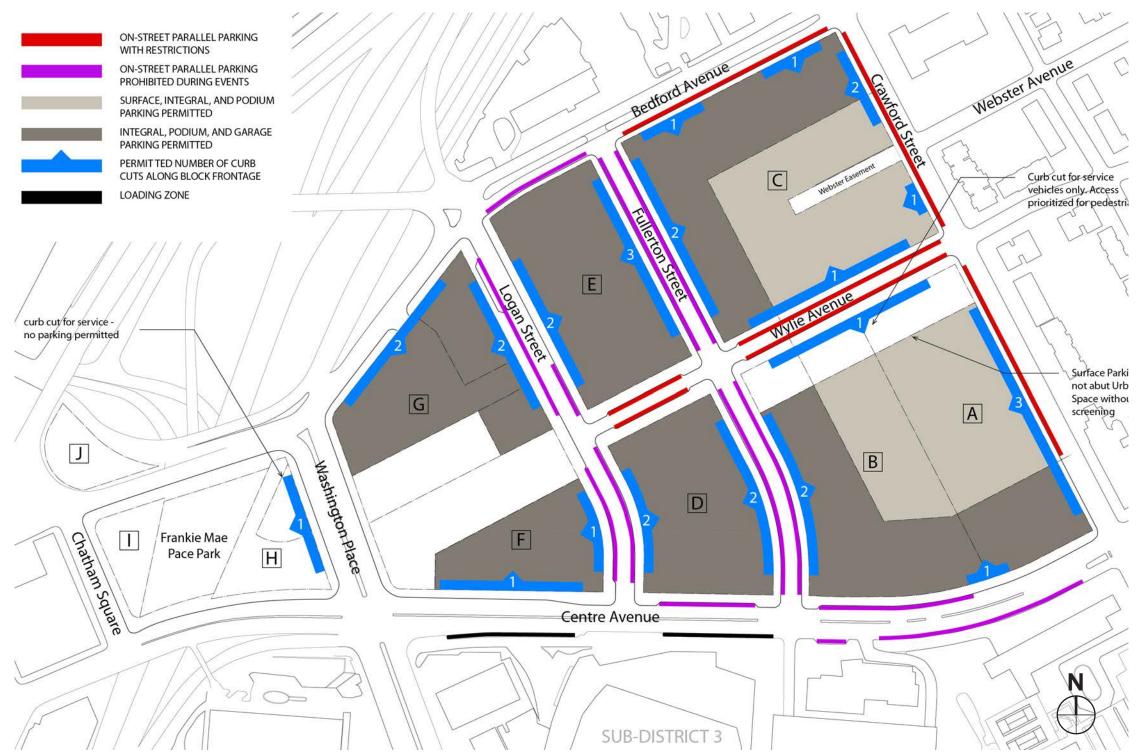


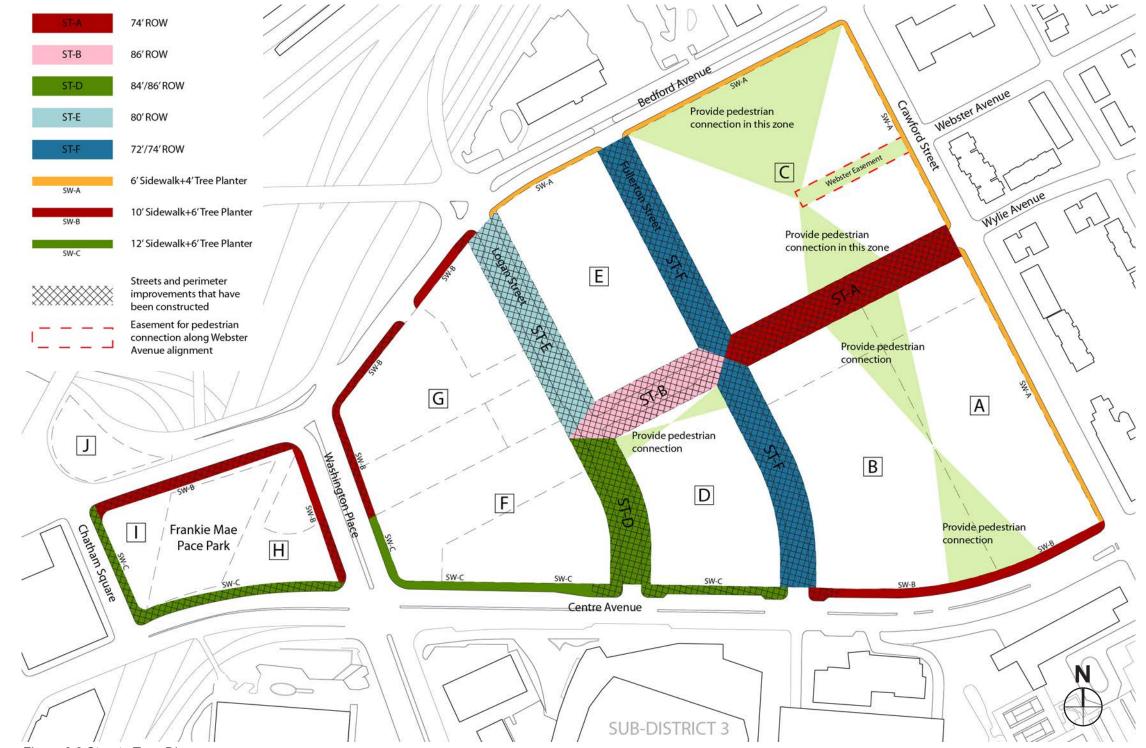
Figure 2.66 Parking and Service Regulating Plan

Amendment to Section 3: Street Types

3.1 Introduction

Figures 3.1 and 3.2 are revised to reflect the Block revisions identified in Section 2.4

Updates to Figure 3.1 Sustainable and Accessible Streets Diagram (Shown below) and Figure 3.2 Streets Type Diagram (Shown right)



Streets with 5% slope or less Streets with more than 5% slope

Figure 3.1 Sustainable and Accessible Streets Diagram

Figure 3.2 Streets Type Diagram

Amendment to Section 3: Street Types

3.2 Street Type A Street constructed

3.3 Street Type B Street constructed

3.4 Street Type C Delete

3.5 Street Type D Street constructed

3.6 Street Type E Street constructed

3.7 Street Type F Street constructed

3.8 Street Type G

3.9 Perimeter Streets

Revised Figures (shown right) to reflect the Block revisions identified in Section 2.4.

3.10 Public Right of Way Materials

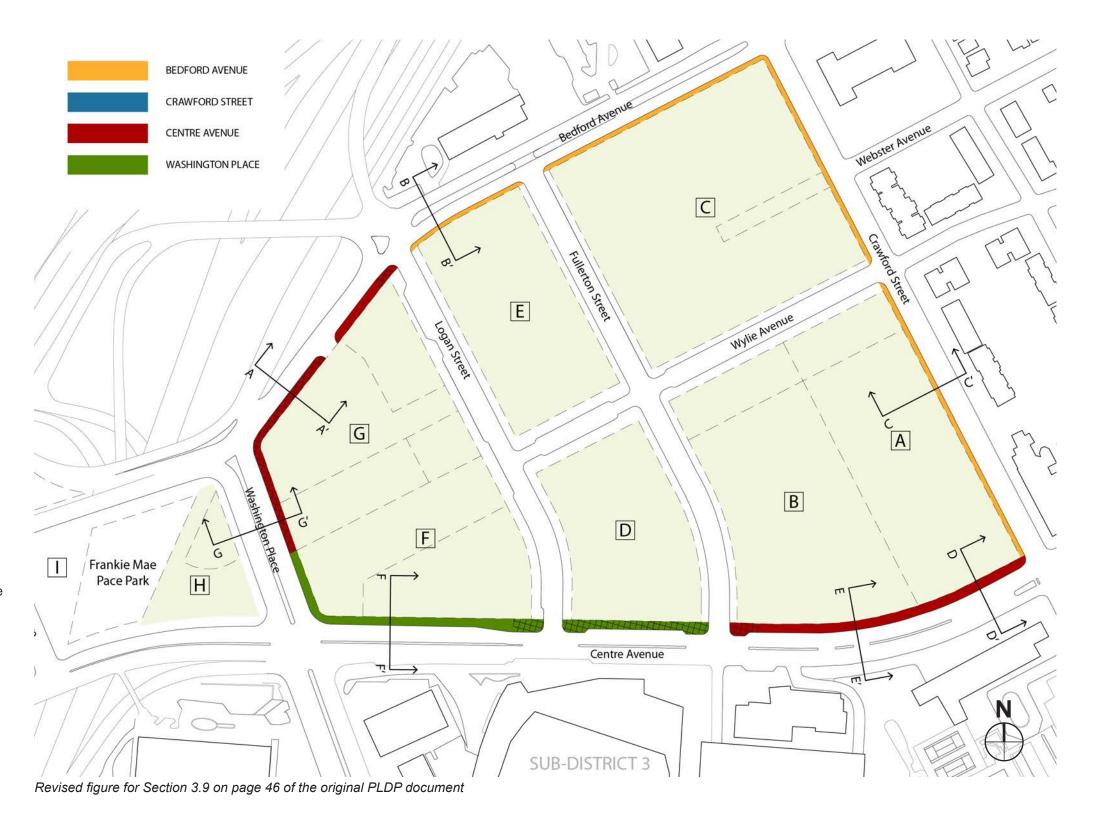
In 2019 Logan Street (Street 1), Fullerton Street (Street 2) and a portion of Wylie Avenue (Street 5) between Logan Street and Crawford Avenue were constructed and dedicated to the City of Pittsburgh as public right-of-way. The details and elements reflecting the Sustainable Streets Guidelines are the basis of future right-of-way standards.

In February 2022 the Art Commission of the City of Pittsburgh approved the standard details, materials and furnishing within the Lower Hill District.

3.10.B Plant Materials

In February 2022 the Art Commission of the City of Pittsburgh approved the standard details, materials and furnishings within the Lower Hill District based on constructed streets.

3.11 Alleys No change



Amendment to Section 4: Building Types & Section 5: Signage Regulations

Section 4: Building Types

Section 5: Signage Regulations

4.1 Introduction
No change

4.2 General Regulations No change

4.3 Building Materials and Systems No change

4.4 Building Elements No change

4.5 Type I Building No change

4.6 Type II Building No change

4.7 Type III Building
No change

5.1 Introduction No change

5.2 District Regulations No change

5.3 Signage Guidelines No change

Section 6. Supplemental Guidelines	Section 7: Open Space, Public Art and Landscape Guidelines	Section 8: Systems and Networks Integration
6.1 Introduction No change	7.1 Introduction No change	8.1 Introduction No change
6.2 Sidewalk Cafes No change	7.2 Urban Open Space Plan Figure 7.2 (shown in next page) is revised to reflect the Block revisions identified in Section 2.4. and as follows: (1) Block A Urban Open Space is revised to identify Block	8.2 Energy District and Private Utility Systems Integration No change
6.3 Lighting No change	A2 and B2 Urban Open Spaces, (2) Block F2 Urban Open Space revised to be developed in two phases, (3) Block G4 Urban Open Space is added to conform to the approved FLDP, (4) Block H Urban Open Space is revised to reflect the completed Frankie Mae Pace Park.	8.3 Transit and Bicycle Network Connections No change
6.4 Materials No change	Figures 7.3, 7.4, 7.9, and 7.16 (shown on page 17,18) are revised accordingly.	8.4 Pittsburgh 2030 District Initiative No change
6.5 Furnishings In February 2022 the Art Commission of the City of Pittsburgh approved the standard details, materials and furnishings within the Lower Hill District based on constructed streets.	7.3 Public Art Figure 7.22 (shown on page 19) is revised to reflect the Block and Urban Open Space revisions identified in Section 7.2.	8.5 Transportation Demand Management No change
	7.4 Plant Palette No change	
	7.5 Plant Palette Streetscapes No change	

Section 7: Open Space, Public Art and Landscape Guidelines

7.2 Urban Open Space Plan

The Urban Open Space plan is revised to orient the spaces into a series of accessible areas along the historic Wylie Avenue and as an extension of the completed Frankie Mae Pace Park. A variety of sizes and configurations are planned to accommodate small, medium and large gatherings which shall promote small businesses and cultural activities.

Figure 7.2 is revised to reflect the Block revisions identified in Section 2.4. and as follows: (1) Block A Urban Open Space is revised to identify Block A2 and B2 Urban Open Spaces, (2) Block F is revised to reflect the configuration of F2 Urban Open Space and F1 development parcel, (3) Block G4 Urban Open Space is added to conform to the approved FLDP, (4) Block H Urban Open Space is revised to reflect the completed Frankie Mae Pace Park.

Figures 7.3, 7.4, 7.9, and 7.16 are revised accordingly.

Updates to Figure 7.2 Shown right Updates to Figure 7.3, 7.4, 7.9 and 7.16 are shown in the next two pages



Figure 7.2 Open space framework plan showing open spaces and street trees along planted verges

Section 7: Open Space, Public Art and Landscape Guidelines

7.2 Urban Open Space Plan

Updates to Figure 7.3, 7.4, shown below



Figure 7.3 Enlarged illustrative plan showing a small adjacent pavilion /restaurant with an outdoor dining terrace, pylon marking the entry plaza, and a tree-lined promenade.




Figure 7.4 Aerial photo showing the constructed Frankie Mae Pace Park

Section 7: Open Space, Public Art and Landscape Guidelines

7.2 Urban Open Space Plan

Updates to Figure 7.9 and 7.16 shown below

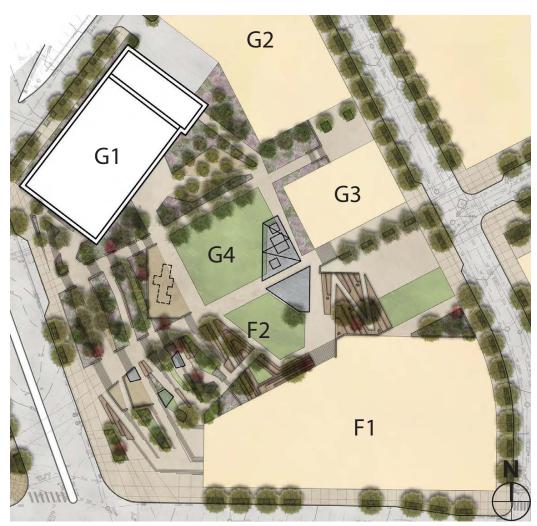


Figure 7.9 Enlarged illustrative plan showing the layout of open space in Block F and G



Figure 7.16 Enlarged illustrative plan showing the layout of open space in Block A and B

Section 7: Open Space, Public Art and Landscape Guidelines

7.3 Public Art

Figure 7.23 is revised to reflect the Block and Urban Open Space revisions identified in Section 7.2.

Updates to Figure 7.23 Shown right

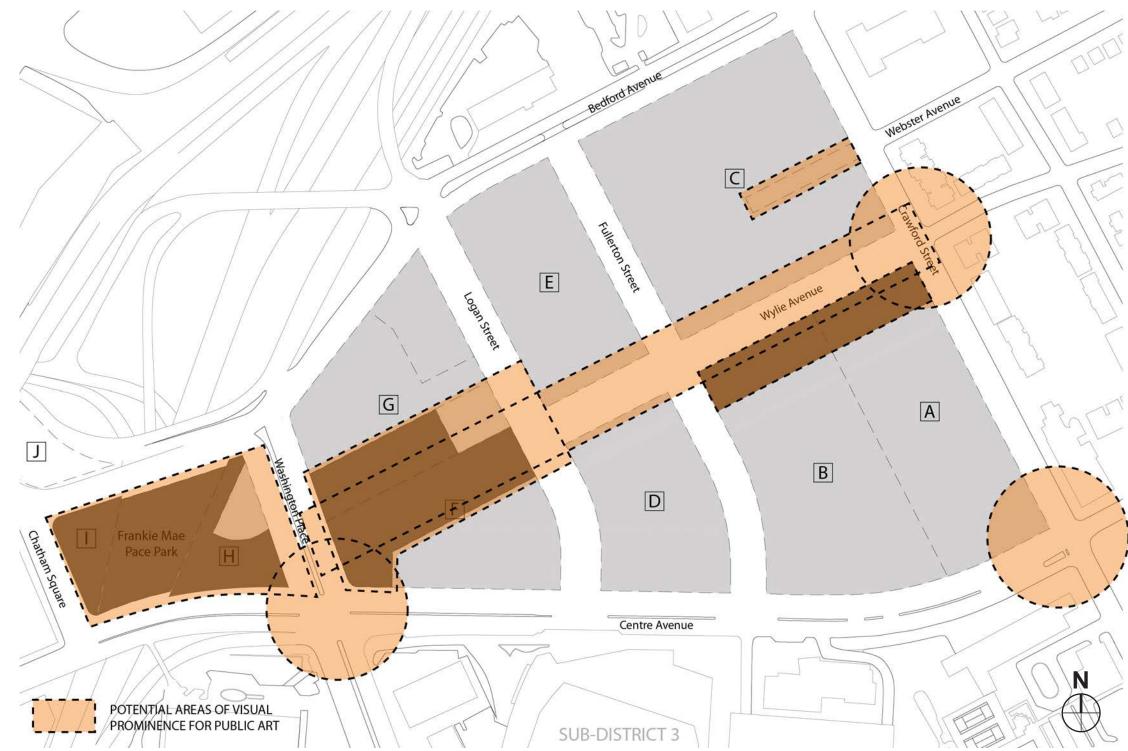


Figure 7.23 Plan showing potential locations of art installations.

Amendment to Section 9: Transit and Pedestrian Improvements

9.1 Recommended Perimeter Street Improvements

No change

9.2 Intersection Pedestrian amenities

Figure 9.10 is deleted, refer to the Transportation Report dated January 19, 2021, as approved by Planning Commission and Department of Mobility and Infrastructure for signalization improvements, which incorporate the Block revisions identified in Section 2.4.

9.3 Traffic Signalization

Figure 9.11 is deleted, refer to the Transportation Report dated January 19, 2021, as approved by Planning Commission and Department of Mobility and Infrastructure for signalization improvements, which incorporate the Block revisions identified in Section 2.4.

Amendment to Section 10: Illustrative Master Plan

10.1 Introduction

Figure 10.3 is revised to reflect the Block revisions identified in Section 2.4 and resulting Urban Open Space plan and the completed projects and concurrent FLDP as of this date (G1, G4, E, Frankie Mae Pace Park).

10.2-10.9 Sections deleted

Updates to Figure 10.3 Illustrative Master Plan (Shown right)



Amendment to Section 10: Illustrative Master Plan

10.10 Multi-User Parking Application

Figure 10.45 is deleted and replaced with Table 3: Parking Allocation from the Transportation Report dated January 19, 2021, as approved by Planning Commission and Department of Mobility and Infrastructure.

Table 3: Parking Allocation (Shown right)

TABLE 3 PARKING ALLOCATIONS **Proposed Shared Parking Facilities of the 28-Acre Site Development Pittsburgh Lower Hill Transportation Study Allegheny County, Pennsylvania**

	Weekday													
Building Component	Daytime				Evening									
	Parcel A	Parcel B	Parcel C	Parcel D2 ⁽¹⁾	Parcel E ⁽²⁾	Parcel G1- G4	Parcel G2 ⁽³⁾	Parcel A	Parcel B	Parcel C	Parcel D2 ⁽¹⁾	Parcel E ⁽²⁾	Parcel G1- G4	Parcel G2 ⁽³⁾
Capacity	219	219	500	125	850	180	85	219	219	500	125	850	180	85
Use														
Retail					43							92		
Restaurant					5							13		
Apartments ⁽⁴⁾	219	219	500	35	41	105		219	219	500	35	41	105	
Hotel					71		85					159		85
Office ⁽⁴⁾				90	237	75					40	25	20	1
Entertainment Venue - Employees					5							22		
Total	219	219	500	125	402	180	85	219	219	500	75	352	125	85
Total Spaces Available for Public/Event Parking	0	0	0	0	448	0	0	0	0	0	50	498	55	0

⁽¹⁾ In Parcel D2, BPG allocated 90 spaces during weekday daytime and 40 spaces during all other times for office use. During all times, 35 spaces were allocated for apartment use. All remaining spaces are available for public/event

Source: Trans Associates

⁽²⁾ Hotel parking allocated by SP+ has been reduced by 85 spaces at all times due to reallocation of 85 hotel spaces into Parcel G2 parking garage. All remaining spaces in the Parcel will be available for public/event parking.
(3) 85 spaces of the parking demand identified in the SP+ analysis for hotel use will be assigned in the Parcel G2 parking garage at all times.
(4) Parking allocations for apartment residents and office executives located in the tower on G1-G4 were determined by BPG.

Amendment to Section 11: Implementation Program

11.1 Implementation Program

11.1.1 Supporting Reports

B. Transportation Study Update prepared by Trans Associates dated January 19, 2021, as approved by Planning Commission and Department of Mobility and Infrastructure replaces prior Study dated May 31, 2013.

11.1.2 Site Control

Subdivision Plan No. 1 recorded September 3, 2015, established the boundaries of right-of-way and perimeter street dedications and transfers.

Streets 3,4 and a portion of 5 are vacated as pursuant to Ordinance_____. They are no longer planned for improvement and the land shall revert to the adjacent properties as shown on Figure 2.24.

11.1.5 Development Program

Update based on Transportation Report values, and post-pandemic market realities (less retail overall, but overall density unchanged from the Transportation Report values):

Residential 1,273 units
Commercial Office: 850,000 sf
Retail: 166,342 sf
Entertainment: 95,000 sf
Hotel: 400 keys
Parking: 2,108 spaces

Public Rescue Station

11.1.6 Infrastructure

In 2019 Logan Street (Street 1), Fullerton Street (Street 2) and a portion of Wylie Avenue (Street 5) between Logan Street and Crawford Avenue were constructed and dedicated to the City of Pittsburgh as public right-of-way. Private and public utilities have been installed sufficient to support planned development.

Streets 3, 4 and the portion of Wylie Street (Street 5) between Logan Street and Washington Place are no longer planned for improvement. These planned streets have been vacated pursuant to Ordinance_____with the transfer of land to the adjacent Blocks as indicated in the revised Figure 2.24.

11.1.9 Urban Open Space

Revised to include reference to planned Urban Open Space on Blocks A2, B2, F2. Urban Open Space on Block G4 has been approved and commenced construction. Urban Open Space on Block H is complete.

Refer to 2.6.d for Schedule and Phasing.

The Lower Hill District Conservancy (LHDC), an unincorporated association, was formed in 2021 and currently owns the land comprising the Parcel G4 open space. LHDC membership is comprised of the owners of the developed land within the Lower Hill District and has the authority to assess the properties for the purposes of maintence and programming of the completed open spaces. LHDC shall also be the owner of the underlying land and improvements of the remaining planned Urban Open Spaces.

11.1.10 Environmental Consequences

In June 2017 the project achieved LEED-ND Gold Level Certification under LEED-ND Version 2009, Stage 2 Submittal.

11.1.13 Development Review Report

\dd:

8. Based on the Planning Commission approval of DCP-ZDR-2021-00265 each developer shall submit with an FLDP application a dashboard reporting back on the terms agreed to date and also reporting on any additional progress on other terms that have been discussed between the community and the development team, consistent with the framework and goals of the CCIP.

Amendment to Section 12: Definitions & Section 13: Development Review Report

Section 12: Definitions

Section 13: Development Review Report

No change

No change. Provided for reference.